Asbestos Minerals Sites – Initial Screening

Conducted by North Carolina Division of Waste Management, in cooperation with US EPA Region IV and North Carolina Division of Public Health, Health Hazards Control Unit

Site Location: NC-29

A. SITE INFORMATION

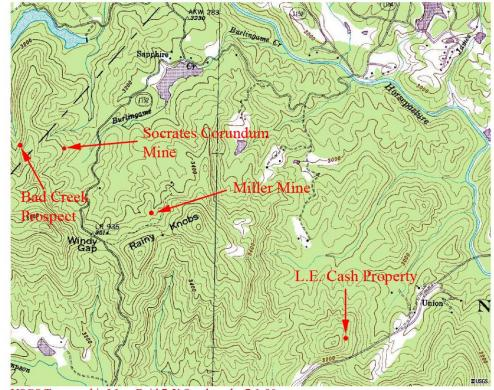
| Historical Name | L. E. Cash Property | | | | | | | | |
|---|---|---|--|--------------|---------------|------------|--------------|--|--|
| Latitude / Longitude | 35.086N -82.988W | | | | | | | | |
| State, County, nearest City/Town | North Carolina, Transylvania, Sapphire | | | | | | | | |
| Site Type | M | ine | | x Pro | spect | Occurrence | | | |
| Mineral reported | chrysotile | | | crocidolite | tremo | lite | Other (name) | | |
| Transfer reported | amosite | | <u>x</u> anthophyllite | | actinolite | | | | |
| | | | | | | | | | |
| B. INFORMATION SOURCES (include publication date) | Conrad and Others (1963, p. 32). USGS 7.5' Topo Map: Reid 7.5' Quad (7-1-90). USGS Orthophotoquad for Reid Quad (3/25/95). USGS color IR photo (1998). Transylvania Co. NCDOT road map (2005). http://www.ncdot.org/it/gis/DataDist/GISCountyMap_TIFs.html. | | | | | | | | |
| | | | | | · · | | | | |
| C. SITE AND AREA RECONNAISANCE Date of Site Reconnaisance 11/9/05 | | | | | | | | | |
| 1. Was the site located and a site | | | • | | | | | | |
| visit completed? | | <u>x</u> Yes No, site could not be located | | | | | | | |
| | | (Please attach a topographic map print showing the site) | | | | | | | |
| 2. Is the site property developed and | | | | | | | | | |
| | in use of any kind? | | x Yes No, site is wooded / undeveloped | | | | | | |
| 3. Land use on site (check all that | | x Residential Commercial Industrial | | | | | | | |
| apply) | | Recreational (golf course, park, etc.) | | | | | | | |
| | | Construction or clearing in progress | | | | | | | |
| | | Other (please describe below) Yes (Please describe below) | | | | | | | |
| 4. Are there large areas of bare soil | | | Yes | (Please de | escribe belov | v) | | | |
| visible on the property? | | X_ | _ | 3. | | | | | |
| 5. Are there residences, apartments, | | X | _ Yes | N | Го | | | | |
| stores or businesses, or day care | | Please note which, and describe the item and its location | | | | | | | |
| facilities on the site, or within 200 feet of it? | | (relative to the site) below. | | | | | | | |
| 6. Where is the nearest residence, | | x N/A (addressed at 5 above) | | | | | | | |
| place of business, or place frequented | | | | | | | | | |
| by local residents located, in relation | | (Place and distance/direction to site) | | | | | | | |
| to the site? | | (The and distance, direction to site) | | | | | | | |

| 7. Are any physical barriers present | Yes <u>X</u> No | | | | |
|---|-----------------|--|--|--|--|
| (fences, gates) that prevent access? | | | | | |
| | Description | | | | |
| D. ADDITIONAL INFORMATION | | | | | |
| (Indicate by letter and number which topic the information supports) | | | | | |
| C1. Reconnaissance was conducted on public roads in the vicinity of the L. E. Cash property prospect. The actual active mine was not visited. | | | | | |
| C2. The property is wooded but photo inspection indicates that a residence may be within 200 feet of the prospect or enclosing ultramafic rock body. | | | | | |

Directions to the Prospect:


The L. E. Cash prospect is located 2 miles south of Oakland, a community on U.S. Highway 64. The prospect is 1.0 mile south of the Horsepasture River about 500 feet north of SR 1189.

L. E. Cash Property Transylvania County

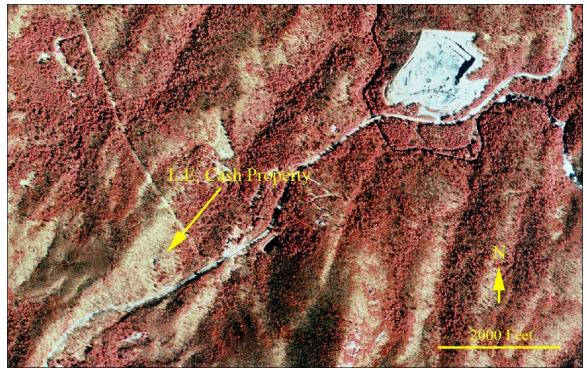


USGS Topographic Map: Reid 7.5' Quadrangle 7-1-90

N **2000 FEET** Scale



USGS Orthophotoquad: Reid 7.5' Quadrangle 3-25-95



Color IR orthophoto (1998) of the L. E. Cash prospect area.